

CHIPPEWA LAKE MASTER PLAN





ACKNOWLEDGMENTS

SPECIAL THANKS TO THE STEERING COMMITTEE MEMBERS, INCLUDING:

MEDINA COUNTY PARK DISTRICT

VILLAGE OF CHIPPEWA LAKE & GLORIA GLENS PARK VILLAGE

LAFAYETTE & WESTFIELD TOWNSHIPS

OHIO DEPARTMENT OF NATURAL RESOURCES

MUSKINGUM WATERSHED CONSERVANCY DISTRICT

CHIPPEWA LAKE OHIO HISTORICAL SOCIETY

MEDINA COUNTY ECONOMIC DEVELOPMENT CORPORATION

MEDINA COUNTY PLANNING COMMISSION

MEDINA COUNTY CHAMBER OF COMMERCE

MEDINA COUNTY ENGINEER'S OFFICE

MEDINA COUNTY SANITARY ENGINEER'S OFFICE

MEDINA COUNTY SOIL AND WATER CONSERVATION DISTRICT

CHIPPEWA YACHT CLUB

THE OAKS LAKESIDE

CITIZENS OF MEDINA COUNTY AND NORTHEAST OHIO

CONTENTS

SECTION 01

SECTION 02

SECTION 03

SECTION 04

SECTION 05

WHY?

SITE HISTORY & CONTEXT

DESIGN PROCESS

GUIDING PRINCIPLES

EXISTING CONDITIONS

OVERALL SITE

FOCUS AREA

SITE ANALYSIS

SECTION 06

PUBLIC ENGAGEMENT

OVERVIEW

PUBLIC MEETING #1 RESULTS

ONLINE SURVEY #1 RESULTS

ONLINE SURVEY #2 RESULTS

PUBLIC MEETING #2 & LIVE SURVEY RESULTS

SECTION 07

PLAN

MASTER PLAN

FOCUS AREA CONCEPTS

SECTION 08 SECTION 09

PHASING

APPENDIX

CARRYING CAPACITY STUDY



CHIPPEWA LAKE MASTER PLAN

The key to a successful public space master plan is initial and continual engagement with users (residents, stakeholders, regulatory agencies, and owner personnel). This people-first approach, in conjunction with understanding the area, results in an interactive process where the final plan is truly developed by the people.


While public input is important to plan development, the environment they utilize becomes equally important. The Chippewa Lake ecology shows signs of concern with poor water quality, continuous flooding, and deteriorating plant life. Where human recreation is integrated into a deteriorated ecosystem, special care shall be considered to the protection and enhancement of ecological assets.

To develop a strong vision for such an area, understanding the area's past is another key element to creating a meaningful and sustainable master plan. The Chippewa Lake area has been widely used as a regional recreational gathering space for more than 100 years, and societal evolution will help inform the next transformation.





Signs welcoming visitors to Chippewa Lake.



WHY?

CREATING A **DESTINATION**, "THE PEOPLE'S PLAN"

OPPORTUNITY TO **PROTECT** AND **ENHANCE** ECOLOGICAL ASSETS



HIGHLIGHT HISTORICAL SIGNIFICANCE




UNCOVER EXISTING PHYSICAL, EMOTIONAL, AND NATURAL HIGHLIGHTS



HISTORY & CONTEXT





As Chippewa Lake is Ohio's largest inland glacial lake, the area is a natural gathering space. Native inhabitants used the lake long before the expansion of European settlers into the newly opened Western Reserve. Chippewa Lake became a destination for colonial settlers to swim, fish, and picnic. In the late 1800's, the lake became a regional destination, with picnic grounds, social gatherings, swimming beach, a steamboat, and a manual roller coaster. At this time, the lake was deemed private and coincided with the ownership of the amusement park.


Around the turn of the 19th century, Chippewa Lake evolved into a family-friendly amusement park, with music, dancing, and food stands. The Amusement Park grew over time and by the Roaring 1920's, became a destination for rides, food, music, and dancing. The regional attraction thrived for several more decades until it closed its doors in 1978, when the park struggled to compete against the growing Cedar Point and Geauga Lake amusement parks and the surrounding steel and rubber industries had closed or relocated.





NATIVE AMERICAN HUNTING & GATHERING AREA

COLONIAL DEVELOPMENT









Since 1978, the amusement park remained largely untouched, but with decades of neglect, nature slowly started to reclaim the site with trees and vegetation growing through park attractions. In the late 2000's, a majority of the amusement park attractions were demolished with only several left remaining, becoming historic relics of what was once was a thriving destination.

Medina County Park District acquired the lake in 2007, and the amusement park in 2020, with the goal for Chippewa Lake to become an iconic regional park within Medina County.

With an understanding of Chippewa Lake's history, an obvious and important condition is determined:

A Place for Gathering





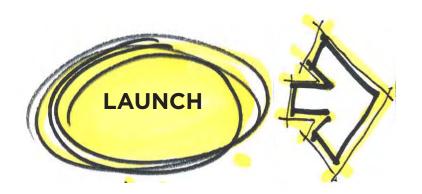
DESIGN PROCESS

The design process guides the public to produce a 'Vision'; it is a series of steps that help create the framework for understanding the beginning, development, and finalization of the plan.



Former amusement park relic; "tea cup" ride.

SIX STEPS



LAUNCH

Project Launch & Kick-Off Meeting



GATHER, ASSESS, ENVISION

- Assemble Project Data
- Existing Conditions Analysis
- Initial Concepts
- Steering Committee Meeting #1



ENGAGE, STEP 1

- Public Meeting #1
- Online SurveySteering Committee Meeting #2



REFINE & DRAFT

- Concept Refinement
- Draft Report
- Online Survey
- Steering Committee Meeting #3



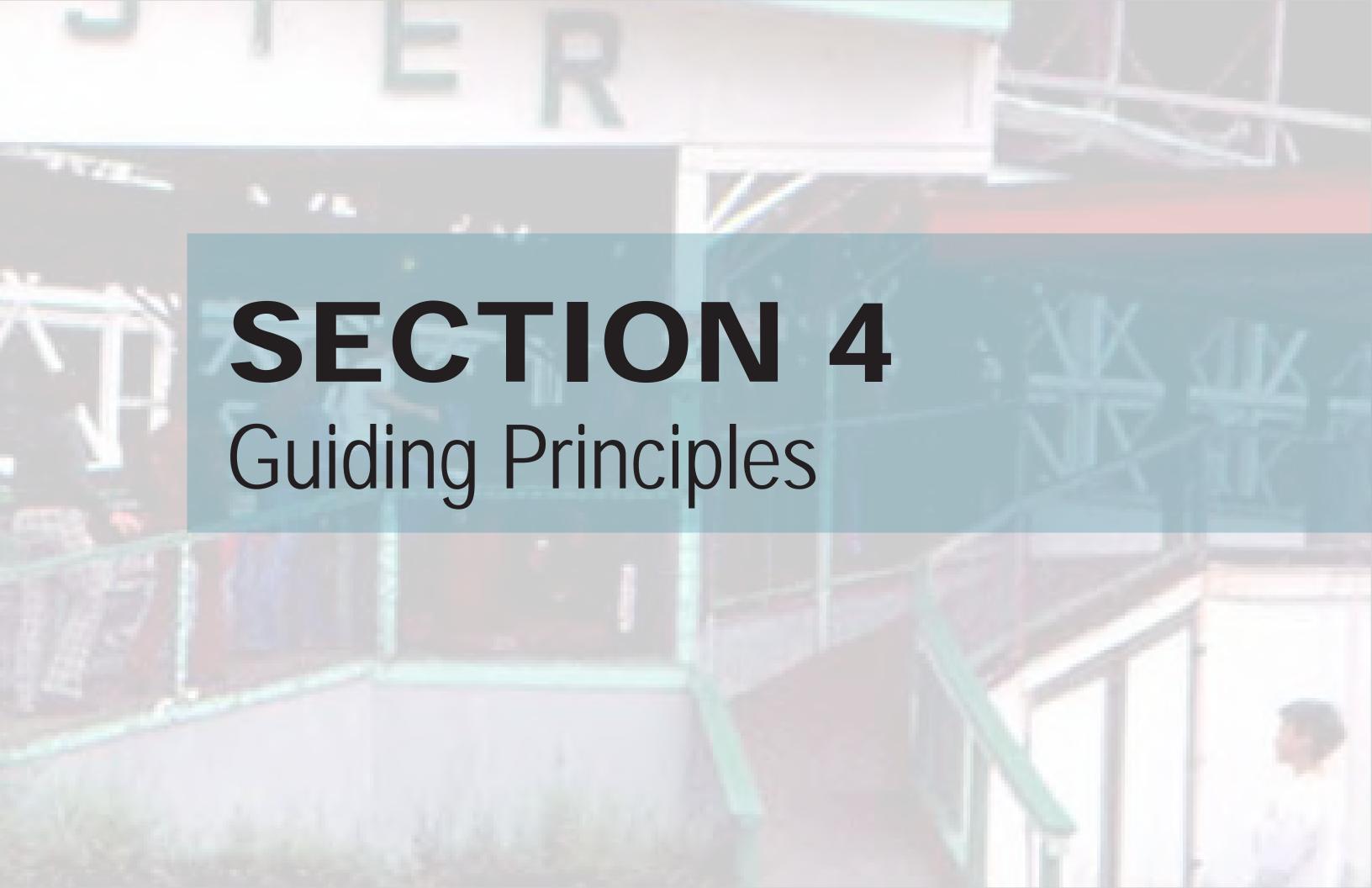
ENGAGE, STEP 2

- Public Meeting #2
- Live Survey



FINALIZE & IGNITE

- Final Report
- Carrying Capacity Analysis



GUIDING PRINCIPLES

Through data gathering, initial client meetings, and conversations with stakeholder groups, several items kept arising:

- Flooding is a significant issue.
- · Lake health is a concern.
- Overcrowding is a concern for residents as the area becomes a public park.

Based on this information, the planning team listened and developed three guiding principles, with definitions to influence the design process.

ECOLOGY

THE DESIRE TO HELP HEAL THE
ENVIRONMENT THROUGH CONSERVING,
RESTORING, AND RECLAIMING
ECOLOGICAL FUNCTIONS, INCLUDING
STORMWATER MANAGEMENT, HABITAT
RESTORATIONS AND CONSERVATION.

RECREATION

AN **ACTIVITY OF LEISURE**,
REFRESHING THE MIND, BODY,
AND SPIRIT THROUGH PLAY AND
RELAXATION.

EQUITY

IDENTIFYING ISSUES, BIASES, AND CULTURE OF AN AREA TO PROMOTE AND EXPAND **OPPORTUNITIES FOR ALL USERS**.

NOTE:

The guiding principles for the project were developed through existing conditions gathering / assessments, and stakeholder group discussions.



The Plan reflects a balance of recreation and ecology, creating public access points to the lake while protecting its wildlife.