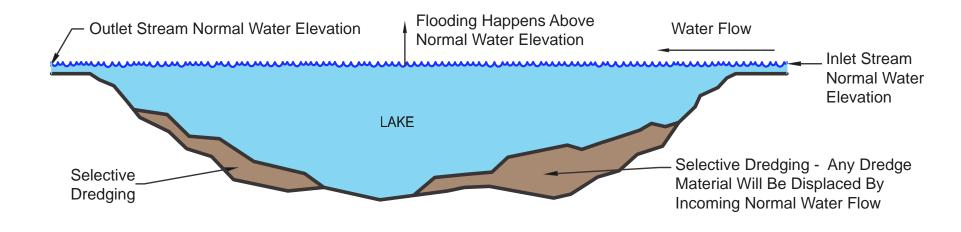
SECTION 7 The Plan

CHIPPEWA LAKE MASTER PLAN OVERALL SITE



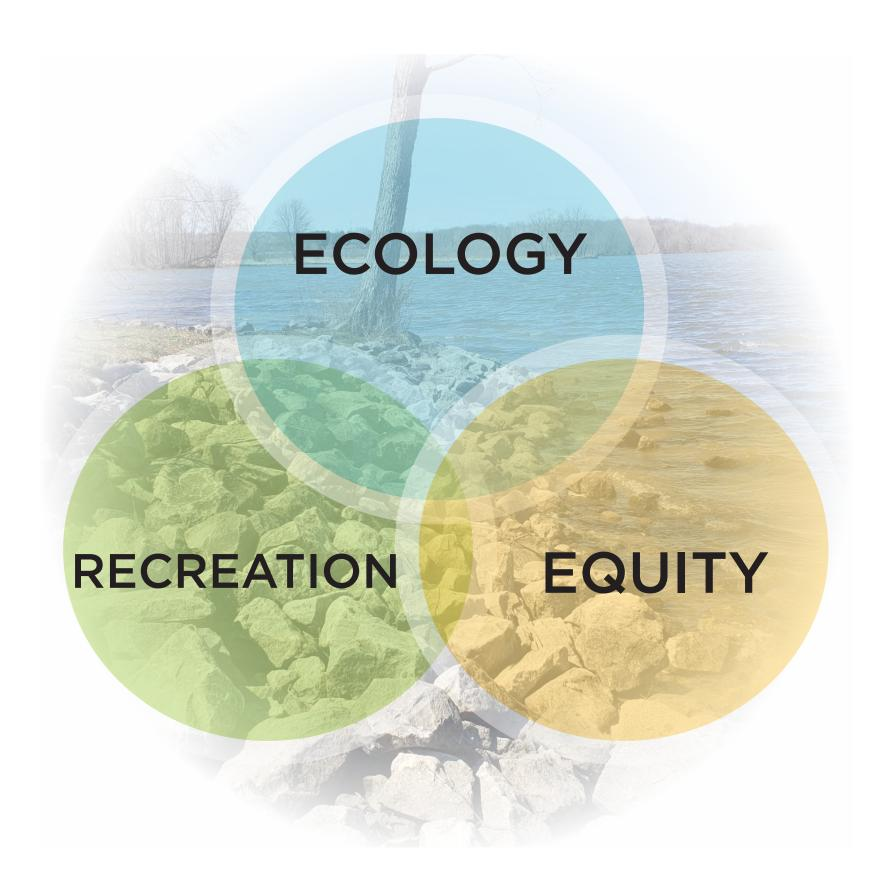
Dredging is the removal of sediments and debris from the bottom of lakes, rivers, harbors, and other water bodies. Water bodies are dredged for navigation and environmental reasons. It increases the depth of navigable area to ensure safe passage of watercraft. It also removes nutrient-rich sediments and toxic substances, reduces rooted aquatic plant growth, lessens sediment re-suspension by wind and waves, and improves fish habitat. Any form of dredging will need to be confirmed with a Dredging Feasibility Study.



LEGEND

AGRIDULTURAL LANDS WETLANDS FLOODPLAIN PARK DISTRICT PROJECT FOCUS AREA PARK DISTRICT LAKEFRONT PRIVATE &/OR SUBDIVISION **LAKEFRONT** STORMWATER MANAGEMENT PASSIVE ACTIVE ACTIVE + PASSIVE

CHIPPEWA LAKE MASTER PLAN FOCUS AREA



LEGEND

- SHORELINE/STREAM RESTORATION
- **NATIVE MEADOW**
- SHELTER/SNACK STAND/PADDLE CRAFT RENTAL
- PADDLE CRAFT LAUNCH & STAGING AREA
- **PARKING**
- **OBSERVATION TOWER**
- **ASPHALT TRAIL**
- LITTLE DIPPER INTERPRETIVE PLAZA
- ARCADE BLOCK
- SILVER BULLET PLAZA
- **PAVILION**
- **SEAT NODES**
- **RENOVATED PIER**
- AMPHITHEATER/OVERLOOK
- NATURE PLAY & BUG RIDE FOUNDATION RELIC
- LAKEHOUSE (RENTABLE SPACE, RESTROOMS, LOCAL MUSEUM)
- STORMWATER MANAGEMENT
- CHIPPEWA YACHT CLUB
- TRAFFIC CIRCLE W/ FERRIS WHEEL RELIC
- PARK MAIN ENTRANCE W/ ENTRY SIGN
- **HIKING TRAILS**
- 22 **STONE TRAIL**
- PICNIC GROUNDS
- PARKER BEACH HOMESTEAD INTERPRETIVE PLAZA & SHELTER
- THE OAKS LAKESIDE RESTAURANT
- **ENTRY DRIVE**
- PARK SECONDARY ENTRANCE
- **SLED HILL**
- POTENTIAL SWIM AREA
- **EXISTING BRIDGE**
- **SIGNAGE**



CHIPPEWA LAKE MASTER PLAN: ECOLOGY



LEGEND

SHORELINE/STREAM RESTORATION

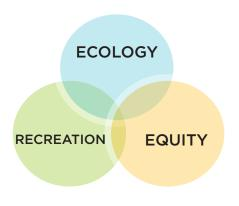
NATIVE MEADOW RENOVATED PIER

AMPHITHEATER/OVERLOOK

STORMWATER MANAGEMENT

POTENTIAL SWIM AREA







CHIPPEWA LAKE MASTER PLAN: RECREATION



LEGEND

- **NATIVE MEADOW**
- SHELTER/SNACK STAND/PADDLE **CRAFT RENTAL**
- PADDLE CRAFT LAUNCH & STAGING AREA
- **PARKING**
- **OBSERVATION TOWER**
- **ASPHALT TRAIL**
- LITTLE DIPPER INTERPRETIVE PLAZA
- ARCADE BLOCK
- SILVER BULLET PLAZA
- **PAVILION**
- **SEAT NODES**
- **RENOVATED PIER**
- AMPHITHEATER/OVERLOOK

- NATURE PLAY & BUG RIDE FOUNDATION
- LAKEHOUSE (RENTABLE SPACE, RESTROOMS, LOCAL MUSEUM)
- CHIPPEWA YACHT CLUB
- **HIKING TRAILS**
- STONE TRAIL
- PICNIC GROUNDS
- PARKER BEACH HOMESTEAD **INTERPRETIVE PLAZA & SHELTER**
- SLED HILL
- POTENTIAL SWIM AREA
- **EXISTING BRIDGE**
- SIGNAGE







CHIPPEWA LAKE MASTER PLAN: EQUITY



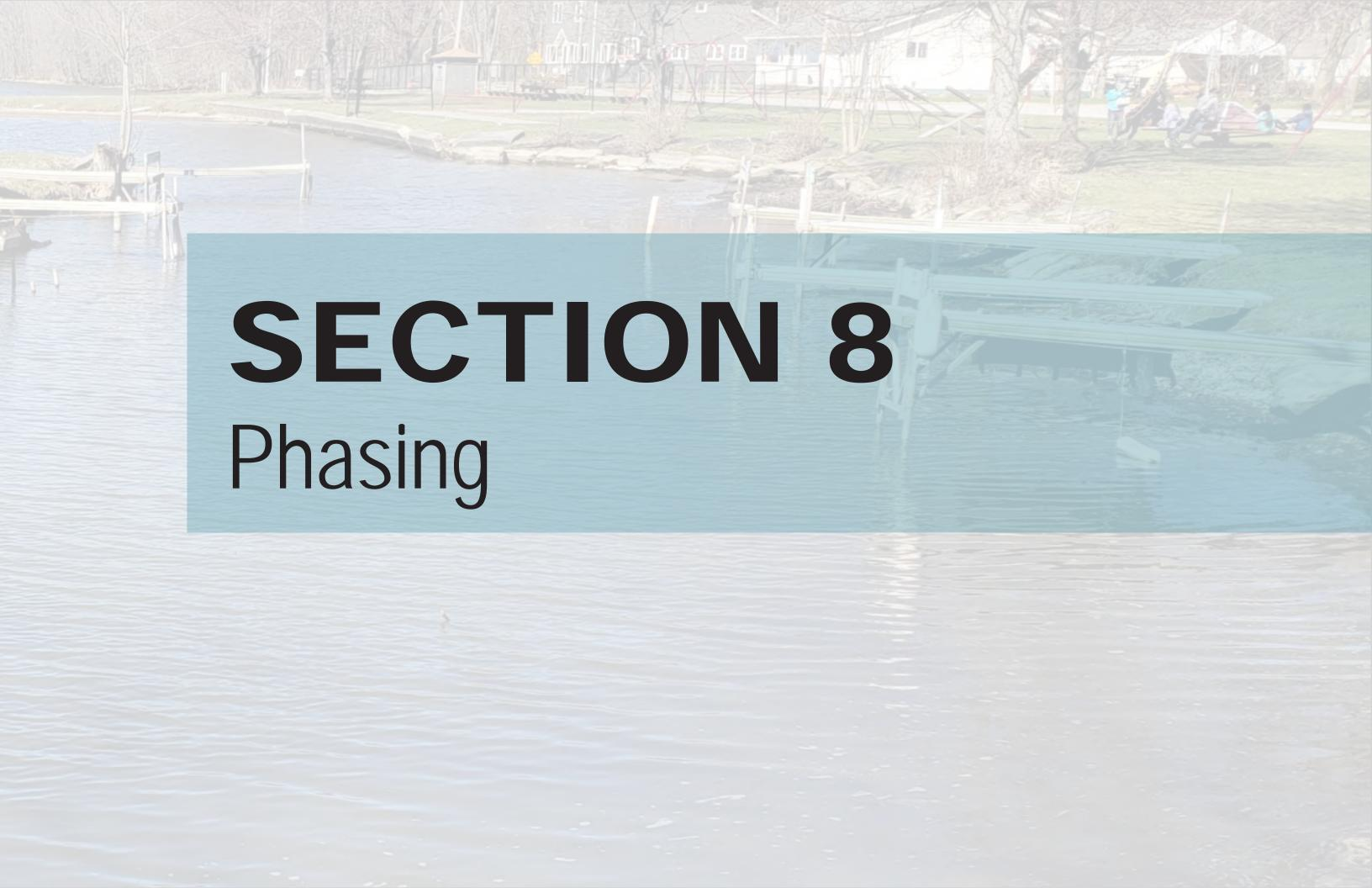
LEGEND

- SHORELINE/STREAM RESTORATION
- **ASPHALT TRAIL**
- **PAVILION**
- **SEAT NODES**
- RENOVATED PIER
- AMPHITHEATER/OVERLOOK
- NATURE PLAY & BUG RIDE FOUNDATION RELIC
- **HIKING TRAILS**
- STONE TRAIL
- PICNIC GROUNDS
- PARKER BEACH HOMESTEAD INTERPRETIVE PLAZA & SHELTER









PHASING AND COST ESTIMATING

PHASE 1 (0-5 YEARS)

NORTH 40 TRAIL WESTERN LOOP

Action	Cost
SITE IMPROVEMENTS	
Earthwork	\$50,000
New Gravel Trail Loop	\$60,000
Trail Subdrain	\$70,000
Drainage	\$15,000
SWP3 Measures	\$10,000
Primitive Hiking Trail	\$2,400
LANDSCAPING	
Repair Disturbed Lawn Areas	\$10,000
Total Construction Cost (Including Contingency & Mobilization)	\$293,600

PHASE 2 (5-10 YEARS)

NORTH 40 TRAILHEAD & EASTERN TRAIL LOOP

Action	Cost
ENTRY DRIVE / TRAILHEAD PARKING	
Earthwork	\$15,000
Asphalt Entry Drive	\$35,000
Trailhead Parking Area	\$48,000
Accessible Curb Ramps & Signage	\$5,000
Drainage	\$10,000
Pavement Striping	\$2,000
Entry Sign	\$12,000
SWP3 Measures	\$5,000
GRAVEL LOOP TRAIL	
Earthwork	\$31,000
Gravel Trail Loop	\$37,200
Trail Subdrain	\$43,400
Trail Drainage	\$9,300
Trail SWP3 Measures	\$6,200
HIKING TRAIL	
Primitive Hiking Trail	\$6,300
TRAILHEAD PLAZA	
Asphalt Path	\$15,000
Pedestrian Interpretive Plaza	\$45,000
Shade Structure	\$120,000
Picnic Tables on Concrete Pads	\$28,000
Trash Receptacles	\$3,000
Interpretive Signage	\$10,000
LANDSCAPING	
Repair Disturbed Lawn Areas	\$6,750
Shade Tree Plantings	\$6,400
Total Construction Cost (Including Contingency & Mobilization)	\$649,600

ADDITIONAL PHASES

Action

Action
DEMOLITION
Clear & Grub Existing Vegetation
Strip & Stockpile Topsoil
SITE IMPROVEMENTS
Selective Dredging
Shoreline Restoration (east & west lake shores)
Stream Restoration
Stormwater Management
Asphalt Drive
Parking Lot
6' Asphalt Path
ADA Curb Ramps
Integral Concrete Curb
Curb Underdrains
Pavement Striping
Traffic Circle
Relocate Ferris Wheel Relic
Asphalt Trail Underdrains
Paddle Craft Launch
Paddle Craft Staging Area
Renovated Pier
Picnic Grounds
Little Dipper Interpretive Plaza / Signage
Silver Bullet Plaza / Signage
Seat Nodes
ARCHITECTURAL ELEMENTS
Pavilion
Lakefront Amphitheater
Lakehouse Building
Shade Pavilion / Small Restroom Building
Snack Shack
Observation Tower

Action

Action
PLAY AREA
Nature Play Area (Bug Ride Foundation Relic)
Arcade Block
Sled Hill
LANDSCAPING
Amend & Respread Topsoil at Traffic Circle & Trail
Fine Grade & Seed Disturbed Lawn Areas at Traffic Circle
Shrubs at Entry Sign
Native Meadow Establishment
SITE FURNISHINGS
Light Poles
Circular Benches
Straight Benches
Trash Receptacles
Porch Swing
Picnic Tables
Amphitheater Seating
SIGNAGE
Entry Sign
Signage